SANTA FLOAT

Turn-by-Turn Directions

December 14 - Green Route 1

December 15 - Red Route 1

December 16 - Blue Route 1

December 17 - Yellow Route 1

December 18 - Orange Route 1

December 19- Green Route 2

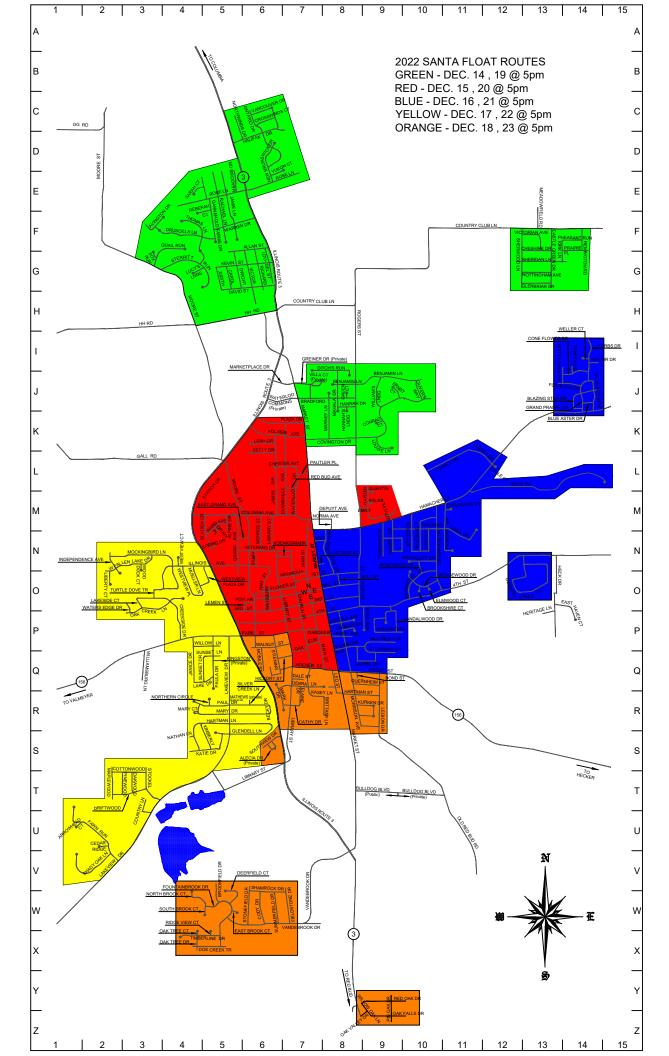
December 20 - Red Route 2

December 21 - Blue Route 2

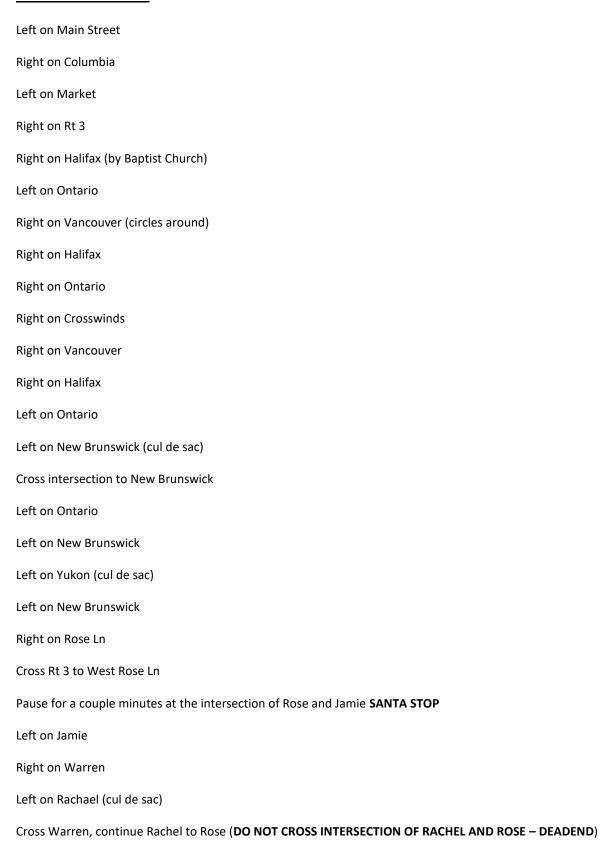
December 22 - Yellow Route 2

December 23 - Orange Route 2





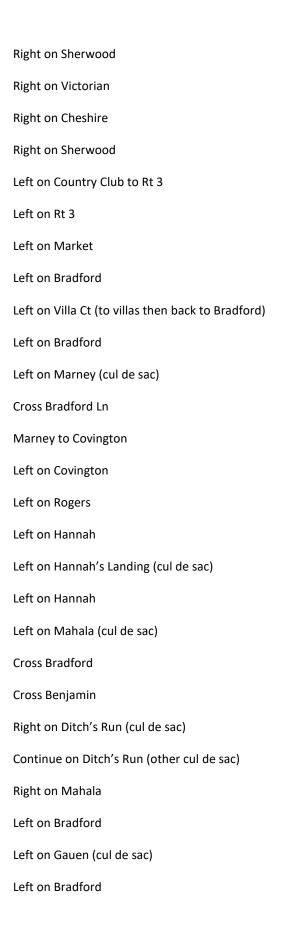
Green Route 1: December 14th



| Pause for a couple minutes at the intersection of Rose and Rachael SANTA STOP |
|--|
| Left on Rose |
| Right on Dannehold Farms Dr (don't go to end – DEADENDS) |
| Left on Sarah Ct (cul de sac) |
| Right on Dannehold Farms |
| Pause for a couple minutes at the intersection of Dannehold and Rose SANTA STOP |
| Right on Rebekah (cul de sac) |
| Right on Dannehold Farms (cul de sac at end of the street) |
| Left on Druscilla |
| Right on Thomas (cul de sac) |
| Back to Druscilla |
| Right on Druscilla to end of street |
| Right on Avington (cul de sac) both sides of Avington |
| Right on Druscilla |
| Right on Thomas at stop sign to Sterritts Run Rd |
| Left on Sterritts Run Rd |
| Right on Lucy's Landing (cul de sac) |
| Right on Sterritts Run (cul de sac) |
| Right on Moore St |
| Right on Quail Run (cul de sac) |
| Right on Fox Run (cul de sac) |
| Right on Quail Run |
| Left on Moore |
| Left on HH Rd |
| North on Rt 3 to Lou Del (farthest entrance) – third left |
| Stay off Lou Del St |
| Left on Allan |

Left on Richard Pause for a couple minutes at the intersection of Richard & Kevin SANTA STOP Right on David Right on Victor (cross intersection) Left on Allan Left on Dwight (cross intersection) Right on David Right on Carol Left on Kevin around bend to Judith Left on David to Rt 3 Right on Rt 3 Left on Country Club Ln to Country Club Hills Subdivision Left on Glenbriar *NEW Street Left on Castle Green Left on Nottingham Right on Sherwood Right on Sheridan Left on Kirk Right on Pheasant Run Right on Remington Right on Prairie Place Right on Kirk Right on Pheasant Run Left on Remington Left on Country Club Ln Left on Castle Green

Right on Cheshire



Left on Rogers

Left on Benjamin (cross Mahala to cul de sac)

Continue on Benjamin across Rogers to Remlok
Right on Oliver's Way

Right on Covington

Right on Ernst (cul de sac)

Right on Covington

Right on William's Landing

Right on Benjamin

Right on Oliver's Way

Right on Covington

Right on Covington

Left on Covington

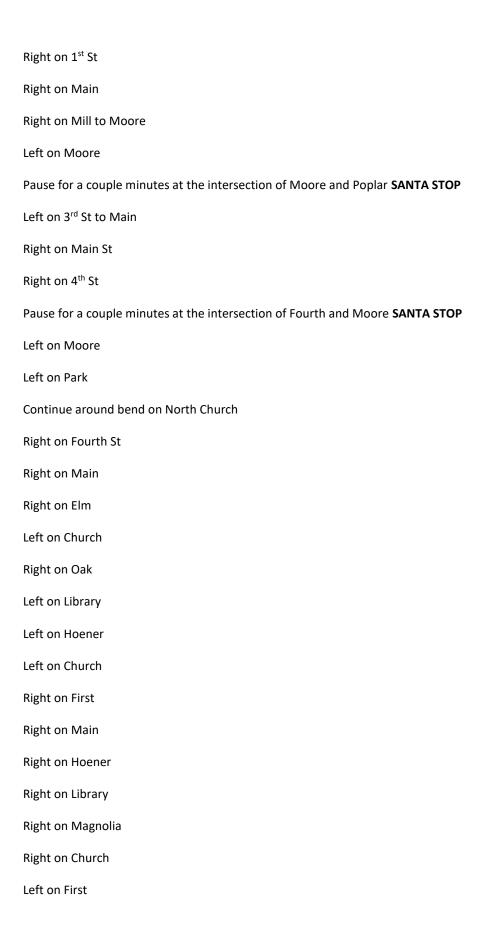
Left on Louise (cul de sac)

Left on Rogers

Red Route 1: December 15th

| From Firehouse go North on Main |
|--|
| Right on Columbia |
| Right on Market |
| Left on Hamacher |
| Left on Natalie *NEW street |
| Left on Hayden *NEW street |
| Right on Caleb (cul de sac) *NEW street |
| Right on Hayden |
| Right on Quentin (cul de sac) *NEW street |
| Left on Hayden |
| Right on Emily *NEW street |
| Left on Rogers |
| Right on Hamacher |
| Right on Market |
| Left on Plaza Dr by Cinema |
| Left on Evansville |
| Right on Columbia |
| Right on James |
| Left on Betty (cul de sac) |
| Left on James |
| Left on Leah (cul de sac) |
| Left on James |
| Pause for a couple minutes at the intersection of James and Kolmer SANTA STOP |
| Right on Kolmer |
| Right on Evansville |
| Left on Chester |

| No on Red Bud |
|---|
| Right on Columbia |
| Left on N Library (low branches) |
| Left on Veterans |
| Right on N Library |
| Left on Koenigsmark (low telephone lines stay left) |
| Right on Church |
| Right on Magnolia |
| Right on N Library (low branches across street – stay left) |
| Left on Veterans |
| Right on Monroe |
| Left on Columbia |
| Left on Moore |
| Right on Illinois |
| Right on Route 3 |
| Right on Columbia |
| Right on Station Crossing (DO NOT GO TO END – NO TURNAROUND) |
| Pause for a couple minutes at the intersection of Station Crossing and Ward Ave SANTA STOP |
| Left on Ward |
| DO NOT TURN ON DRURY PL |
| Left on Alpine Dr (DO NOT TURN RIGHT – NO TURNAROUND) |
| Right on Columbia |
| Right on Grand (low branches across street) |
| Left on Illinois |
| Right on Moore |
| Left on Flower |
| Left on Church |



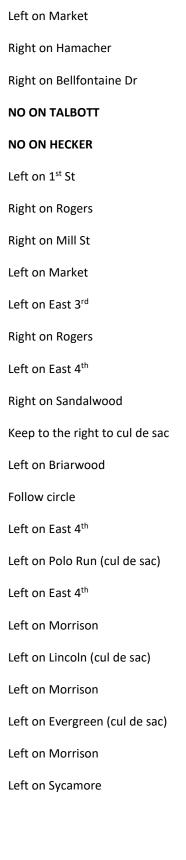
Left on Main

Return to Firehouse

Blue Route 1: December 16th

Right on Main

Left on 1st St



| Right on Laurel |
|--|
| Pause for a couple minutes at the intersection of Laurel and Sycamore SANTA STOP |
| Left on Sycamore |
| Pause for a couple minutes at the intersection of Sycamore and Hillcrest SANTA STOP |
| No on Hillcrest Continue Left on Sycamore |
| Left on Morrison (low branches) |
| Right on Front Street (Hecker Highway) |
| Right on Market |
| Right on 4 th St |
| Left on Rogers |
| Right on Hamacher |
| Right on Washington (do not go to the end – deadend) |
| Pause for a couple minutes at the intersection of Washington and Adams SANTA STOP |
| Left on Adams |
| Right on Adams go around bend |
| Right on Adams Dr |
| Right on Madison |
| Right on Jefferson (around bend) |
| Left on Roosevelt |
| Right on Madison |
| Right on Lincoln (around bend) |
| Right on Roosevelt |
| Cross Madison and around bend to Osterhage |
| Left on Osterhage |
| Left on Hamacher |
| Left on Jefferson |
| Right on Madison |
| Right on Adams |

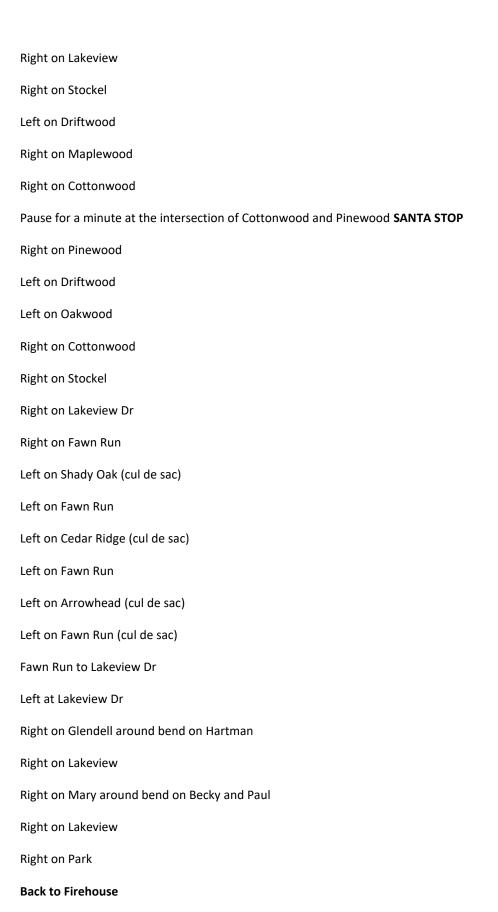
| Right on Hamacher |
|--|
| Right on Ridge Rd (cul de sac) |
| Right on Hamacher to Quail Ridge |
| Left on Grand Prairie |
| Quick left on Blazing Star Dr |
| Left on Grand Prairie Dr to left on Fox Glove |
| Right on Mist Flower |
| Right on Cone Flower |
| DO NOT TURN ONTO SENECA |
| Left on Forbs |
| DO NOT TURN ONTO TAYLOR |
| Left on Weller (cul de sac) |
| Right on Forbs |
| Pause for a couple minutes at the intersection of Forbs and Grand Prairie SANTA STOP |
| Left on Grand Prairie |
| Right on Sunflower |
| Right on Blazing Star Dr |
| Left on Grand Prairie |
| Left on Blue Aster |
| Right on Sunflower |
| Right on Floraville/Hamacher Rd |
| Left on Eagle Ct (cul de sac on left) |
| Go straight across Hamacher onto Legacy Drive (rock cul de sac) NEW* |
| Right on Hamacher |
| Left on Osterhage |
| Left on Madison |
| Left on Fairway |
| Right on Greenview (cul de sac) |
| |

Left on Fairway Left on Links and around bend to cul de sac Left on Fairway around bend to cul de sac Left on Madison Left on Osterhage (almost to other end) Right on Wedgewood Left on Elmwood (cul de sac) Left on Wedgewood Left on Brookshire (cul de sac) Left on Wedgewood to cul de sac Left on Parkwood Left on Rosewood Left on Briarcliff (cul de sac) Right on Osterhage Right on Parkwood (stay on Parkwood and exit on 4th St) Left on 4th St to Country Lakes (make one big circle) Left on 4th St

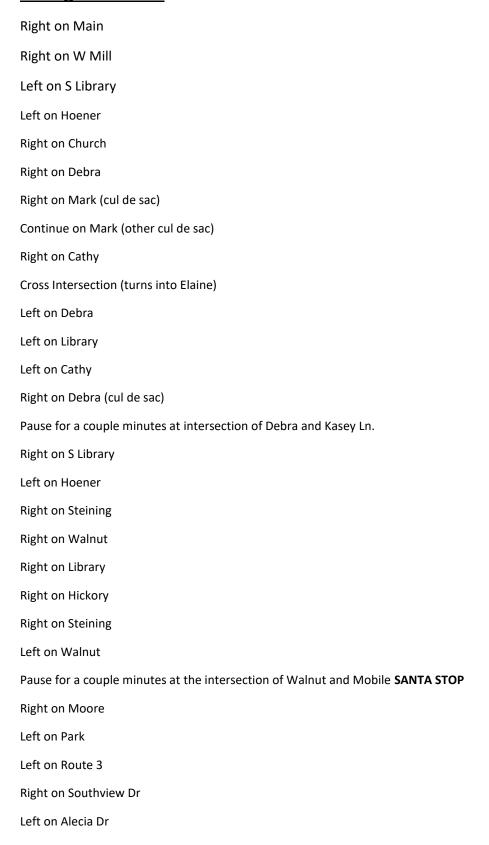
Yellow Route 1: December 17th







Orange Route 1: December 18th



| Right on Southview Dr |
|--|
| Right on Route 3 |
| Right on Vandebrook |
| Right on Fieldstone |
| Left on Shamrock |
| Pause for a couple minutes at the intersection of Shamrock and Summerfield SANTA STOP |
| Left on Summerfield |
| Right on Vandebrook |
| Right on Cody |
| Left on Shamrock |
| Left on Stonefield |
| Right on Vandebrook |
| Right on Fountain Brook |
| Right on East Brook (cul de sac) |
| Right on Fountain Brook |
| Right on Deerfield (cul de sac) |
| Right on Fountain Brook |
| Pause for a couple minutes at the intersection of Fountain Brook and Brookfield |
| Right on North Brook (cul de sac) |
| North Brook changes to South Brook (cul de sac) |
| Right on Fountain Brook |
| NO LEFT ON VANDEBROOK |
| Continue on Fountain Brook |
| Right on Timberline |
| Right on Ridgeview (cul de sac) |
| Right on Timberline |
| Right on Oak Tree (cul de sac) |
| Right on Timberline (cul de sac) |
| Right on Oak Tree |
| Left on Doe Creek |
| Left on Fountain Brook |

Right on Vandebrook to Route 3 Right on Route 3 to Oak Valley Left on Oak Valley Right on Willow Oak Left on Oak Falls Pause for a couple minutes at the intersection of Oak Falls and Pin Oak SANTA STOP Left on Pin Oak Pause for a couple minutes at the intersection of Pin Oak and Red Oak SANTA STOP Left on Red Oak Left on Willow Oak Right on Oak Valley Right on Route 3 Right on South Market Right on Hartman Left on Morrison Right on Hecker Highway/Front St Right on Legion Dr Right on Quernheim Left on Morrison Left on Hartman Right on Legion Right on Morrison Right on Kurken (follow around 2 cul de sacs) Right on Morrison Left on Hartman Right on Market **Return to Firehouse**

Green Route 2: December 19th

| Left on Main |
|---|
| Right on Columbia |
| Right on Market |
| Left on Hamacher |
| Left on Rogers |
| Right on Covington |
| Right on Louise (cul de sac) |
| Right on Covington |
| Left on Conrad Ct (cul de sac) |
| Left on Covington |
| Left on Ernst Ct (cul de sac) |
| Left on Covington |
| Left on Oliver's Way |
| Left on Benjamin |
| Left on William's Landing |
| Left on Covington |
| Left on Oliver's Way |
| Left on Benjamin cross Rogers to cul de sac |
| Left on Mahala |
| Right on Ditch's Run (both cul de sacs) |
| Right on Mahala |
| Left on Bradford |
| Left on Gauen (cul de sac) |
| Left on Bradford |
| Right on Rogers |
| Right on Hannah |

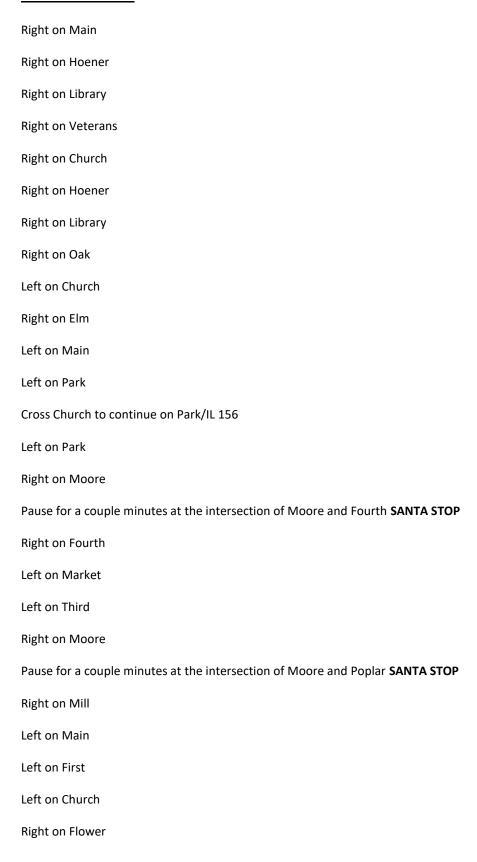
| Left on Hannah's Landing (cul de sac) |
|---|
| Left on Hannah |
| Left on Mahala (cul de sac) |
| Left on Bradford |
| Right on Marney (cul de sac) |
| Continue straight on Marney to Covington |
| Left on Covington |
| Left on Rogers |
| Left on Bradford |
| Right on Villa Ct to villas then back to Market |
| Right on Market |
| Right on Route 3 |
| Right on Country Club Lane to Remington Ridge |
| Right on Remington |
| Right on Prairie |
| Right on Kirk |
| Right on Pheasant Run |
| Right on Remington |
| Right on Prairie |
| Left on Kirk |
| Right on Sheridan |
| Left on Castle Green |
| Right on Glenbriar *NEW Street |
| Right on Sherwood |
| Right on Nottingham |
| Left on Castle Green |
| Left on Sheridan |

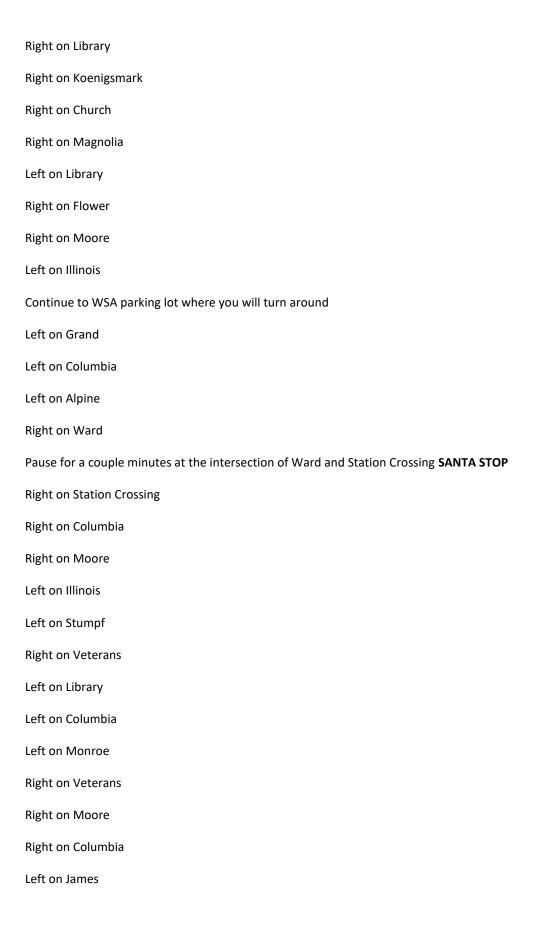
| Right on Sherwood |
|--|
| Right on Cheshire |
| Left on Victorian |
| Left on Sherwood |
| Left on Cheshire |
| Left on Castle Green |
| Left on Country Club |
| Cross Route 3 to continue straight on HH |
| Right on Moore Rd |
| Right on Quail Run (cul de sac) |
| Right on Fox Run (cul de sac) |
| Right on Quail Run |
| Left on Moore |
| Left on Sterritt Run |
| Right on Lucy's Landing (cul de sac) |
| Right on Sterritt Run (cul de sac) |
| Right on Thomas (cul de sac) |
| Right on Druscilla |
| Right on Avington (Both cul de sacs) |
| Right on Druscilla |
| Right on Dannehold (cul de sac) |
| Left on Rebekah (cul de sac) |
| Left on Dannehold |
| No left on Rose DEAD END |
| Left on Sarah (cul de sac) |
| Right on Dannehold |
| Pause for a couple minutes at the intersection of Dannehold and Rose |

| Left on Rose |
|---|
| Pause for a couple minutes at the intersection of Rachael and Rose |
| Right on Rachael (cul de sac) |
| Right on Warren |
| Left on Jamie |
| Pause for a couple minutes at the intersection of Jamie and Rose |
| Right on Rose across Route 3 to Northwinds |
| Left on New Brunswick |
| Right on Yukon (cul de sac) |
| Right on New Brunswick (cul de sac) |
| Left on Ontario |
| Right on New Brunswick |
| Left on Ontario |
| Right on Halifax |
| Left on Vancouver |
| Left on Crosswinds |
| Right on Ontario |
| Right on Vancouver |
| Right on Halifax to Route 3 go to Lou Del – third entrance to the right |
| Right on David |
| Right on Judith |
| Right on Kevin |
| Right on Carol |
| Left on David |
| Left on Dwight |
| Right on Allen |
| Right on Victor |

| Left on David |
|---|
| Left on Richard |
| Right on Allen |
| Right on Lou Del |
| Pause for a couple minutes at the intersection of Lou Del and Kevin SANTA STOP |
| Left on Kevin to Route 3 |

Red Route 2: December 20th

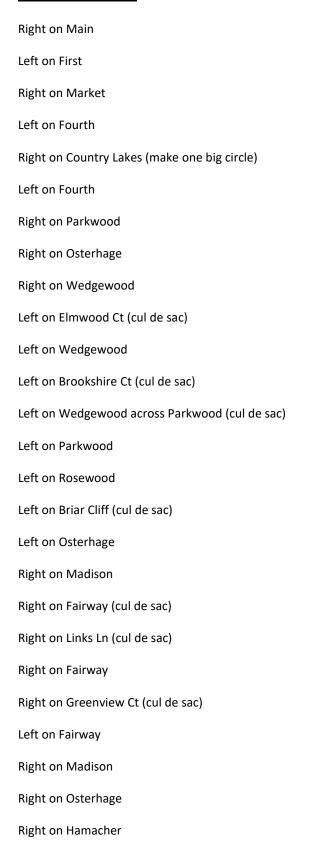




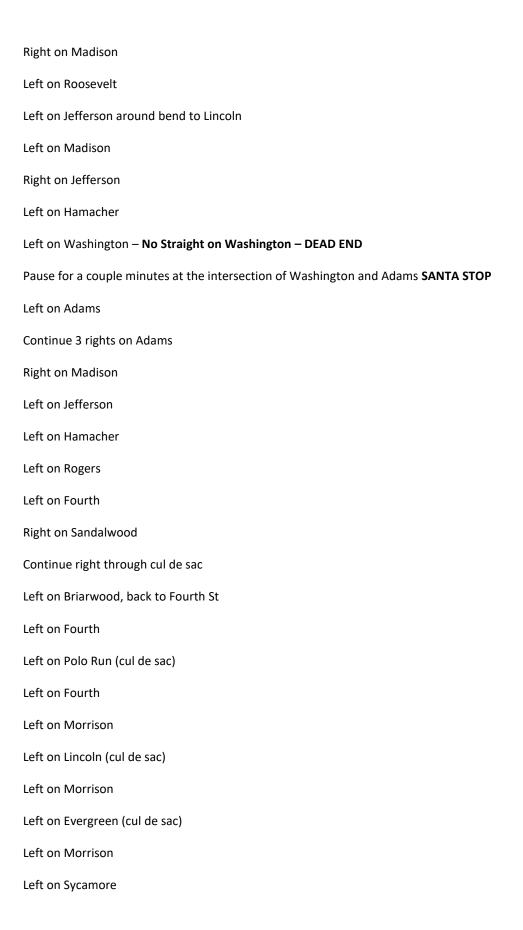
| Left on Betty (cul de sac) |
|--|
| Left on James |
| Left on Leah (cul de sac) |
| Left on James |
| Right on Kolmer |
| Right on Evansville |
| Left on Columbia |
| Left on Waterloo take bend around onto Chester Ave |
| Left on James |
| Left on Columbia |
| Right on Market |
| Left on Hamacher |
| Left on Rogers |
| Right on Emily *NEW street |
| Left on Hayden *NEW street |
| Right on Quentin (cul de sac) *NEW street |
| Left on Hayden |
| Left on Kaleb (cul de sac) *NEW street |
| Left on Hayden |
| Right on Natalie *NEW street |
| Right on Hamacher |
| Right on Market |
| Left on Columbia |
| Left on Main |

Return to Firehouse

Blue Route 2: December 21st

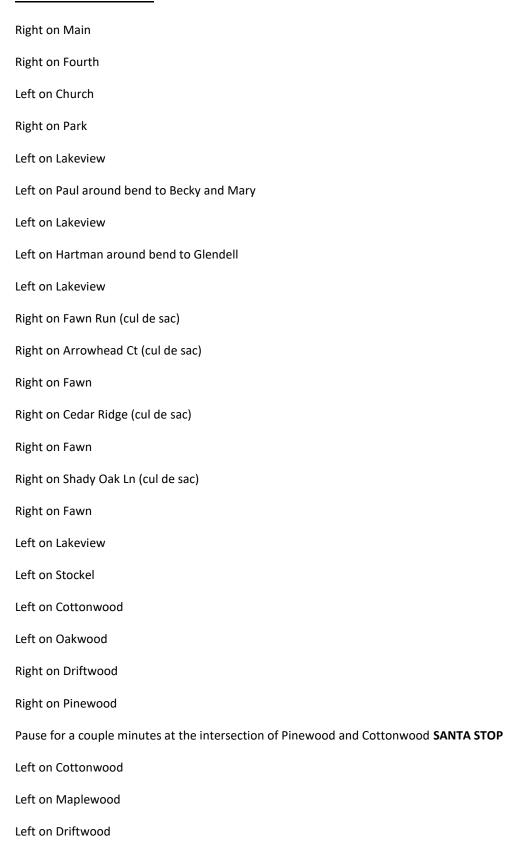


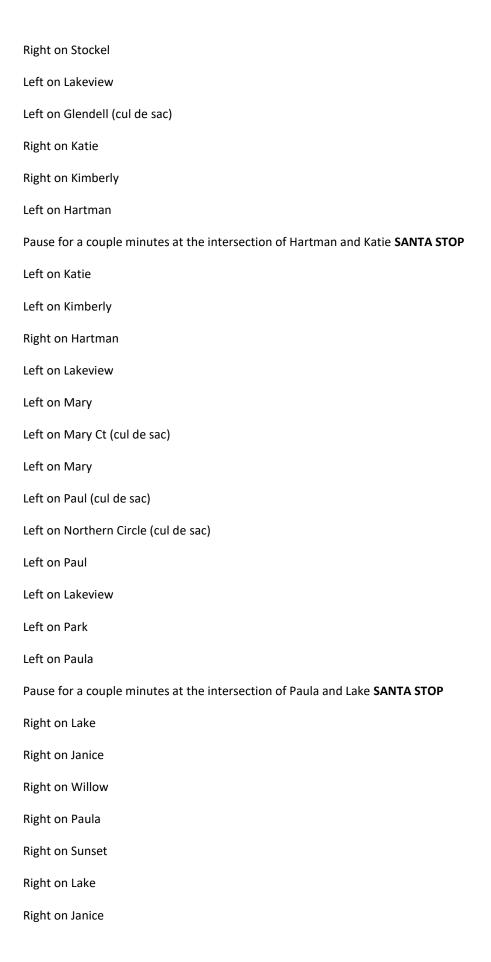
| Right on Ridge Rd (cul de sac) |
|--|
| Right on Hamacher |
| Right on Eagle Ct (cul de sac) |
| Right on Hamacher |
| Left on Sunflower |
| Left on Blue Aster |
| Right on Grand Prairie |
| Right on Blazing Star |
| Left on Sunflower |
| Pause for a couple minutes at the intersection of Grand Prairie and Forbes SANTA STOP |
| Right on Forbs |
| DO NOT TURN ONTO TAYLOR |
| Left on Weller (cul de sac) |
| Right on Forbs |
| Right on Coneflower |
| No on Seneca |
| Left on Mist Flower |
| Left on Foxglove |
| Right on Grand Prairie |
| Right on Blazing Star |
| Right on Grand Prairie |
| Right on Hamacher/Floraville |
| Right on Legacy Drive (rock cul de sac) *NEW |
| Right on Hamacher |
| Left on Jefferson around bend |
| Left on Roosevelt |
| Right on Osterhage |



| Right on Laurel |
|---|
| Pause for a couple minutes at the intersection of Laurel and Sycamore SANTA STOP |
| Left on Sycamore |
| No on Hillcrest |
| Pause for a couple minutes at the intersection of Hillcrest and Sycamore SANTA STOP |
| Left on Morrison |
| Right on Front |
| Right on Market |
| Right on Third |
| Left on Rogers |
| Left on Mill |
| Right on Market |
| Right on First |
| Right on Rogers |
| Right on Mill |
| Right on Bell |
| Left on First |
| Right on Bellefontaine |
| Left on Hamacher |

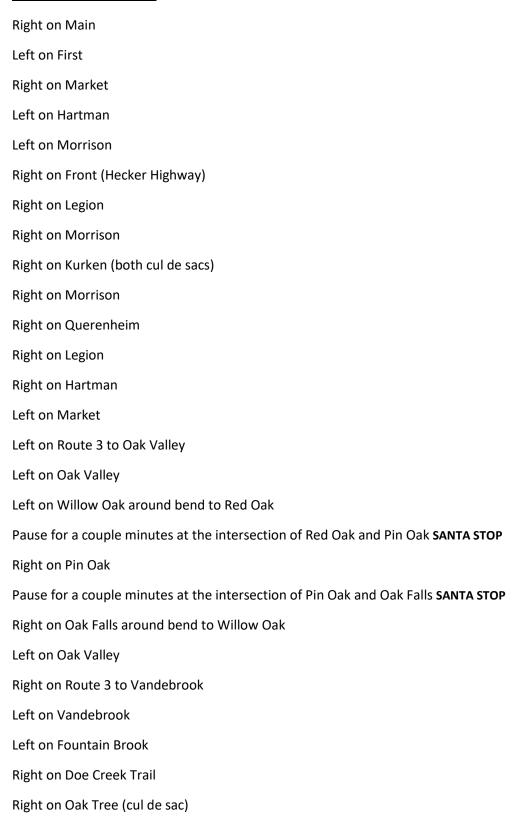
Yellow Route 2: December 22nd





Left on Park Right on Creekside around bend to Lakeside Right on Oak Creek Dr. U-turn at Water's Edge Follow Oak Creek across Creekside (cul de sac) Right on Creekside Right on Turtle Dove around bend to Mockingbird Left on Mockingbird Left on Illinois Left on Turtle Dove around bend to Mockingbird Left on Mockingbird Cross Illinois Left on West Fallen Lake Left on Wood Duck Ct (cul de sac) Left on West Fallen Lake Left on Independence (cul de sac) Left on West Fallen Lake Left on Liberty Ct (cul de sac) Right on West Fallen Lake Left on Independence Right on Mockingbird Left on Illinois Left on Westview (cul de sac) Left on Illinois Right on Westview Place around bend to Mueller Right on Illinois

Orange Route 2: December 23rd



| Right on Timberline (cul de sac) |
|---|
| Left on Ridgeview Ct (cul de sac) |
| Left on Timberline |
| Left on Fountain Brook |
| Right on East Brook Ct (cul de sac) |
| Right on Fountain Brook |
| Right on Deerfield (cul de sac) |
| Right on Fountain Brook |
| Pause for a couple minutes at the intersection of Fountain Brook and Brookfield Dr. SANTA STOP |
| Right on North Brook (cul de sac) continue on to South Brook (cul de sac) |
| Right on Fountain Brook |
| Left on Vandebrook |
| Left on Stonefield |
| Right on Shamrock |
| Pause for a couple minutes at the intersection of Shamrock and Cody Drive SANTA STOP |
| Right on Cody |
| Left on Vandebrook |
| Left on Summerfield |
| Pause for a couple minutes at the intersection of Summerfield and Shamrock Drive SANTA STOP |
| Right on Shamrock |
| Right on Fieldstone |
| Left on Vandebrook |
| Left on Route 3 |
| Left on Southview |
| Left on Alecia |
| Right on Southview |
| Left on Route 3 |
| Right on Park |
| Right on South Library |
| |

Left on Hoener Right on Church Left on Debra (cul de sac) Pause for a couple minutes at the intersection of Debra and Kasey Ln SANTA STOP Continue straight on Debra across Church and Library Streets Right on Mark (both cul de sacs) Right on Cathy around bend to Elaine Left on Debra Left on South Library Left on Cathy around bend to Elaine Left on Debra Right on Library Left on Hoener Pause for a couple minutes at the intersection of Hoener and Steining SANTA STOP Right on Steining Right on Walnut Right on Library Right on Hickory Right on Steining Left on Walnut Pause for a couple minutes at the intersection of Walnut and Mobile SANTA STOP Right on Moore **Return to Firehouse**